AVAILABLE FOR SALE

BAYVIEW "HARBOR DISTRICT"


REDEVELOPMENT/END

USER OPPORTUNITY MILWAUKEE MARINA SITE



1933 and 1933 (R) SOUTH 1ST STREET

MILWAUKEE, WI 53204



Leasing Information:

MARIANNE BURISH, MBA
Executive Vice President
D 414.270.4109
C 414.305.3070
E marianne.burish@transwestern.com

310 W. Wisconsin Ave., Ste. ME110 Milwaukee, WI 53203 T 414.225.9700 www.transwestern.com/milwaukee

GENERAL INFORMATION

Rare large and centrally located 6.8-acre waterfront parcel in the highly desired and quickly redeveloping Bayview/Harbor District submarket. Presently operating as the Milwaukee/Horny Goat Marina, the site is an exceptional mixed-use development opportunity offering a superior combination of suburban-style size and setting, flexible zoning classification, I94 ingress/egress, and high visibility. Developers and end-users alike will appreciate the opportunity to create immediate and long-term value, joining other nearby impactful development initiatives such as the Freshwater Plaza, Water Technology Park, Global Water Accelerator, and others. Call Marianne Burish at 414.270.4109 today to schedule a tour or discuss the property.

₋ist Price	

Tax Key/s

Parcel Size/s

Zoning

Current Use

In Place Business Income

Real Estate Taxes - 2022

Existing Improvements Marina Building

> Boat Slips/Docks Seawall

Boat Lift/Crane

Topography

Environmental

Known Historical Uses

Water Frontage

Special Features or Conditions

Call Broker

1933 S. 1st Street: 4679992230 1933 (R) S. 1st Street: 4679992220

6.796 acres total: 3.74 (Marina building) & 3.056 acres (parking & outdoor storage areas)

IM (Industrial Mixed);

For additional information please go to: http://city.milwaukee.gov/Planning

Milwaukee Marina and boat yard including slip/dock rentals, boat repair and storage, and retail boat & marine supply store.

Yes (Marina operations described above)

1933 S. 1st Street: 4679992230 - \$81,065.88 1933 (R) S. 1st Street: 4679992220 - \$70,841.61

72,207 sf per city records (plus additional 1,458 sf out-building); Wood & Steel framing; slab on grade

16 slips and 2 face docks

Seawall in excellent condition

Stiff Leg Derrick crane certified to 40,000 lb lift capacity

Generally flat

Unknown

WWII shipyard

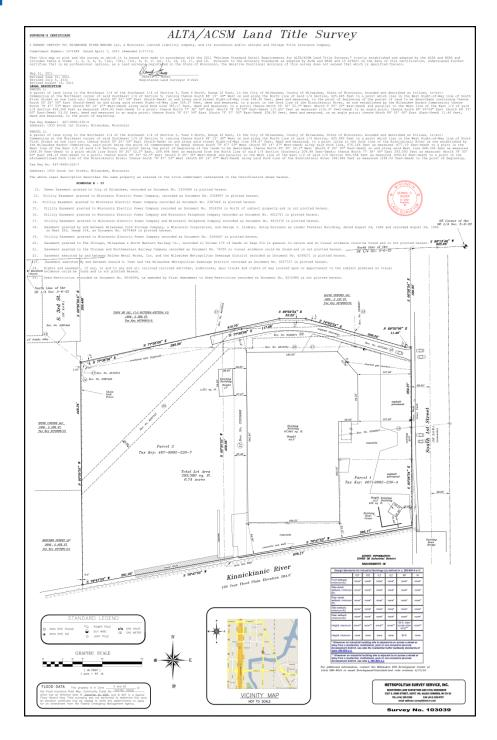
676.89 LF water frontage on Kinnickinnic River (KK River dredged in 2010/2011)

Bid No. 35 (KK River). Seasonal storage leases in place.

All information is furnished from sources judged to be reliable; however, no guarantee is made as to its accuracy or completeness.



SURVEY



PHOTOS (MILWAUKEE MARINA/BOAT YARD SITE)









MORE PHOTOS (MILWAUKEE MARINA/BOAT YARD SITE)



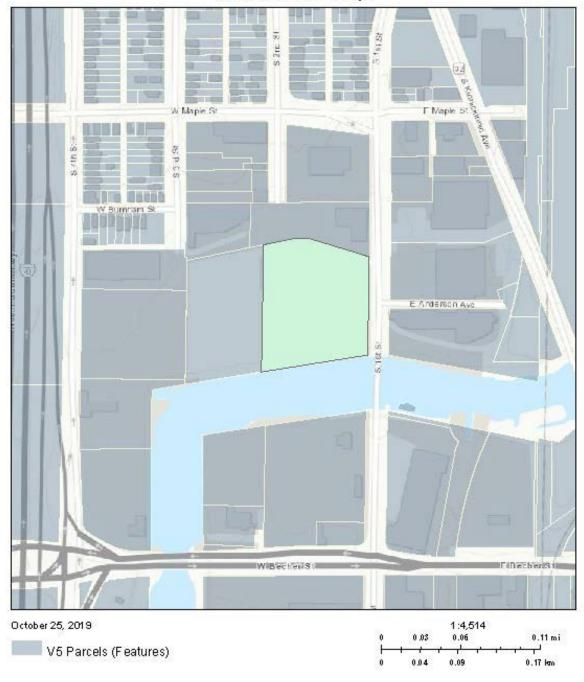






PARCEL MAP - 1933 S. 1ST STREET (4679992230)

ArcGIS Web Map

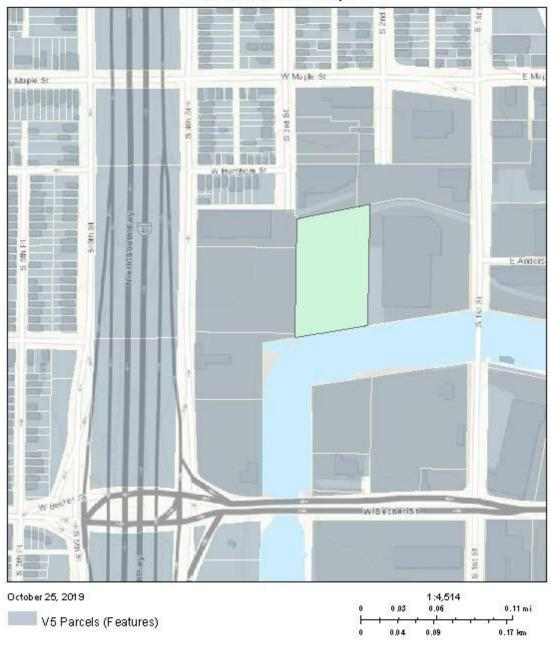


Sources, Earl, HERE, Garmin, Inlamop, Increment P Gorp., GESCO, USGS, PAO, NPS, NRCOV, Geoffsee, KRI, Kataster NL, Ordrance Survey, Earl Japan, NRCI, Earl China (Hong Kong), (c) OpenStreettep contributors, and the GS User Community

Web AppEntider for ArcGIS
Gaundyof Milyosuksa, Earl Canada, Earl, HERE, Garmin, NGREMENT P, USGS, EPA, USDA | Productof the Version 5 State vide Parcel Map Database Project (V5). Created by. The Wassrolm

PARCEL MAP – 1933(R) S. 1ST STREET (4679992220)

ArcGIS Web Map

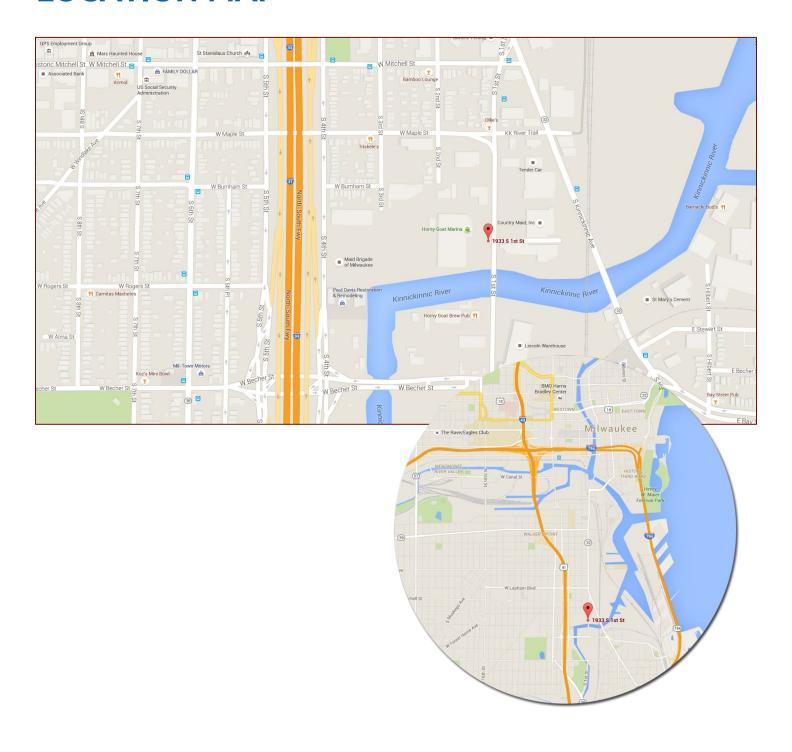


Sources, Earl, HERE, Garrels, hiermop, increment P Gorp., GESCO, USGS, PAO, NPS, NRGAN, Geoffson, IGN, Kadasiar NL, Ordrance Survey, Earl Japon, METI, Earl China (Hong Kong), (c) OpenStreeMap

Web App Salder for And Country of Milyoukes, Earl Consider, Earl, HERS, Country of Milyoukes, Earl Consider, Earl, HERS, Country, NGREWENTP, USGS, EPA, USDA | Productof his Yeston 5 Sale vide Percel Map Database Project (VS). Created by The Wasserin

PG 7

LOCATION MAP



DEVELOPMENTS

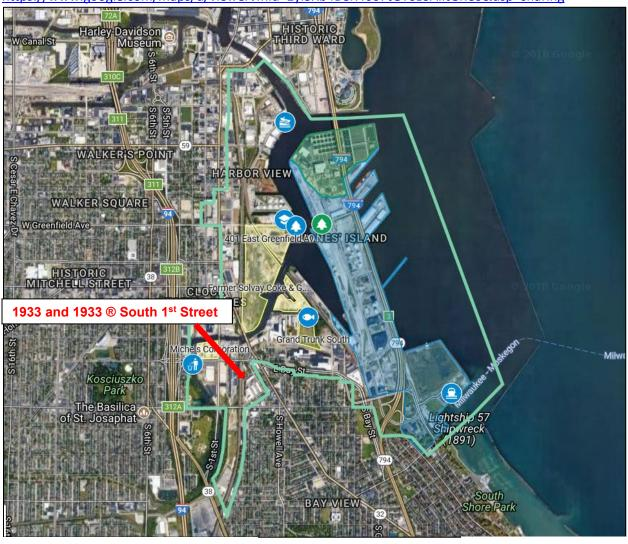


HARBOR DISTRICT PROPERTY (harbordistrict.org)

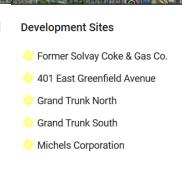
HARBOR DISTRICT MISSION: "To achieve a world class revitalization of Milwaukee's harbor that sets the standard for how waterfronts work – economically, environmentally, and socially – for the next century".

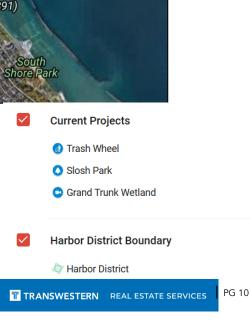
Harbor District Web Site Map

https://www.google.com/maps/d/viewer?mid=1yi3Xb4BeR4667tGYozoAiltGKCo&usp=sharing

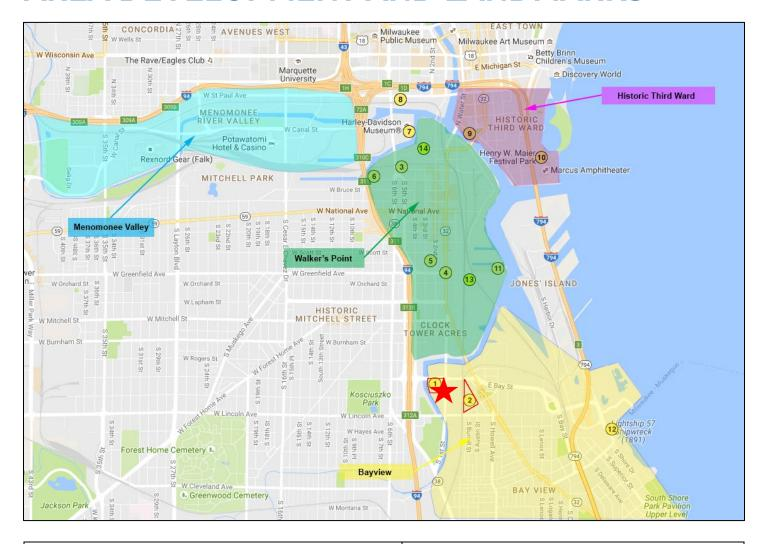








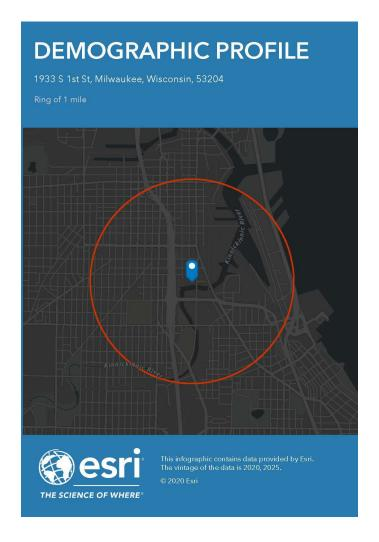
AREA DEVELOPMENT AND LANDMARKS



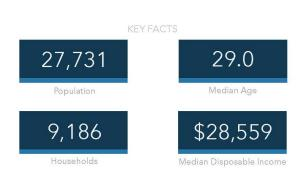
- 1. Restaurant Depot
- 2. 291 Unit "Stitchweld" Apartments
- 3. Iron Horse Hotel
- 4. Freshwater Plaza Development (mixed use)
- 5. Rockwell Automation Headquarters
- 6. Aurora Healthcare Headquarters
- 7. Harley Davidson Museum & Restaurant

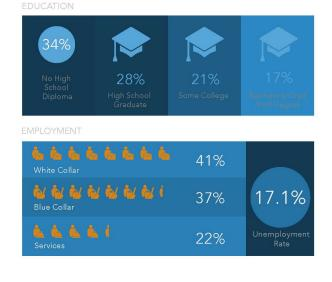
- 8. Amtrak Station & Intermodal Terminal
- 9. Milwaukee Institute of Art & Design (MIAD)
- 10. Henry Maier Festival Grounds (Summerfest Grounds)
- 11. UWM Great Lakes Water Institute
- 12. Lake Express High Speed Ferry Terminal
- 13. Komatsu Site
- 14. Rite-Hite New World Headquarters

DEMOGRAPHICS – 1 MILE

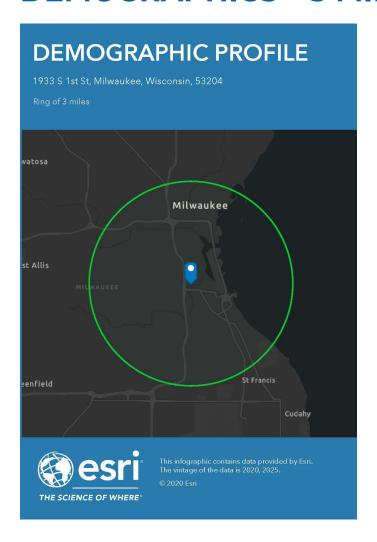




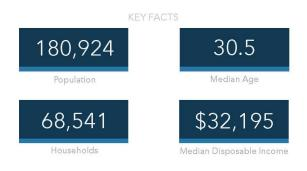


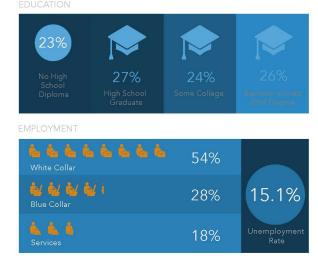


DEMOGRAPHICS – 3 MILES









DEMOGRAPHICS – 5 MILES

